



Vessel Traffic Forecasting in Canada's Pacific Region



Welcome & Introductions

Speakers



Michael Cowdell

President, Westmar Advisors



Tessa Coulthard
Research Lead, Clear Seas

Moderator



Paul Blomerus

Executive Director, Clear Seas



Context: Development on the Pacific Coast

Politics

Ottawa planning 'up-front' approval for projects deemed in the national interest

Internal federal documents suggest legislation could be tabled as early as next month



David Thurton , Darren Major · CBC News · Posted: May 29, 2025 1:54 PM PDT | Last Updated: May 29

First LNG carrier arrives in Kitimat, B.C., as \$40B liquefied natural gas plant prepares to start

By Andrew Kurjata



CBC • Apr 3

Business

China emerging as top customer for Canadian oil shipped via Trans Mountain Pipeline

Shift occurring amid a trade war and U.S. sanctions on crude from Russia, Venezuela

Thomson Reuters · Posted: May 16, 2025 1:37 PM PDT | Last Updated: May 16



BC NDP's contentious fast-track legislation passes in tight vote





By Simon Little & Richard Zussman • Global News
Posted May 28, 2025 5:40 pm • Updated May 28, 2025 8:24 pm • 4 min read



Federal government approves B.C. \$3.5-billion Roberts Bank West Coast container terminal



VESSEL TRAFFIC FORECAST TO 2040 FOR CANADA'S PACIFIC REGION

March 2025



What we found:

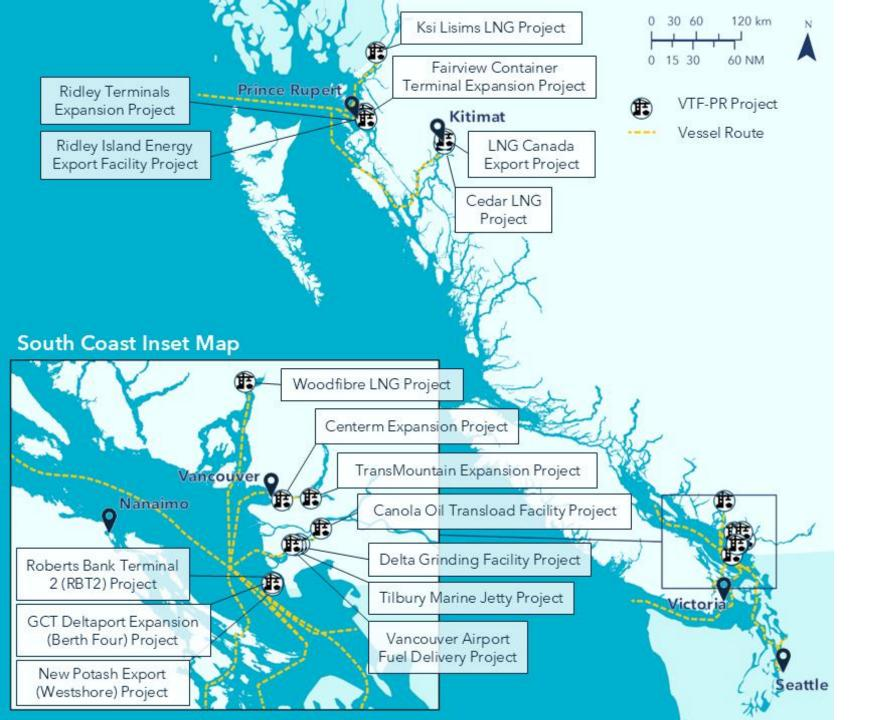
- International vessel traffic could increase 60% by 2040
 - Current average: 3,186 vessels per year
 - 2040 forecast: 5,299 vessels per year
- Tanker traffic will increase significantly (as much as 611%), mainly due to LNG tankers
- Major growth on the North Coast of British Columbia (217%)
- Escort tug traffic will increase as more vessels will require assistance to safely navigate through coastal waters





Types of vessel traffic included in the study:

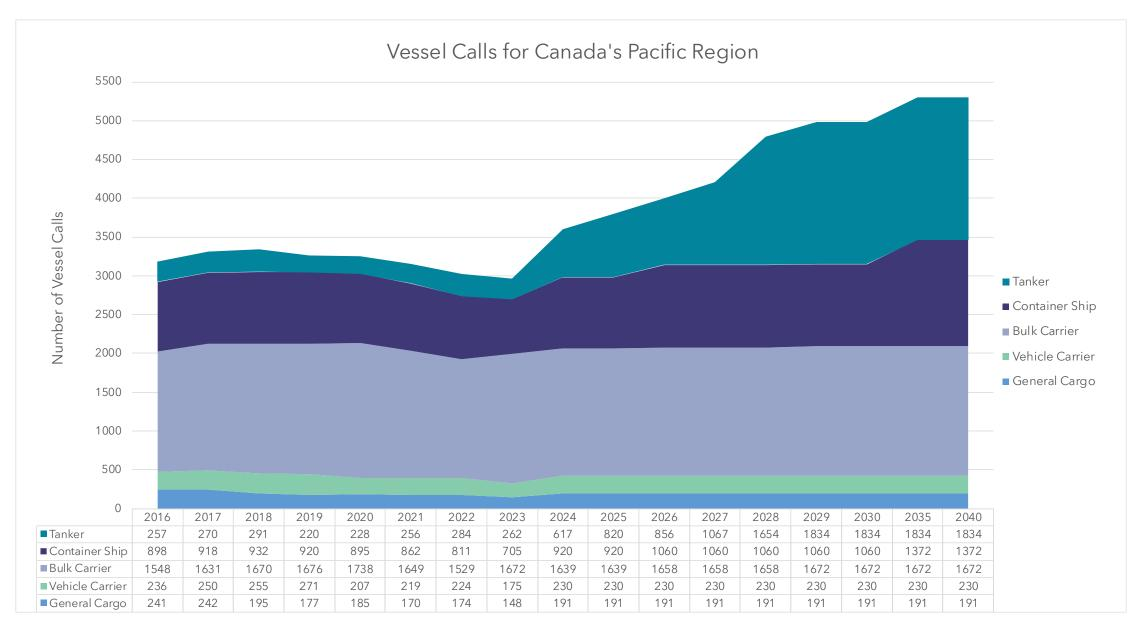
- Commercial vessels > 300 GTs
 - Bulk carriers
 - Container ships
 - LNG/LPG carriers
 - Oil tankers
- Tugs greater than 15 m in length
- Cruise ships excluded





Projects included in the VTF-PR

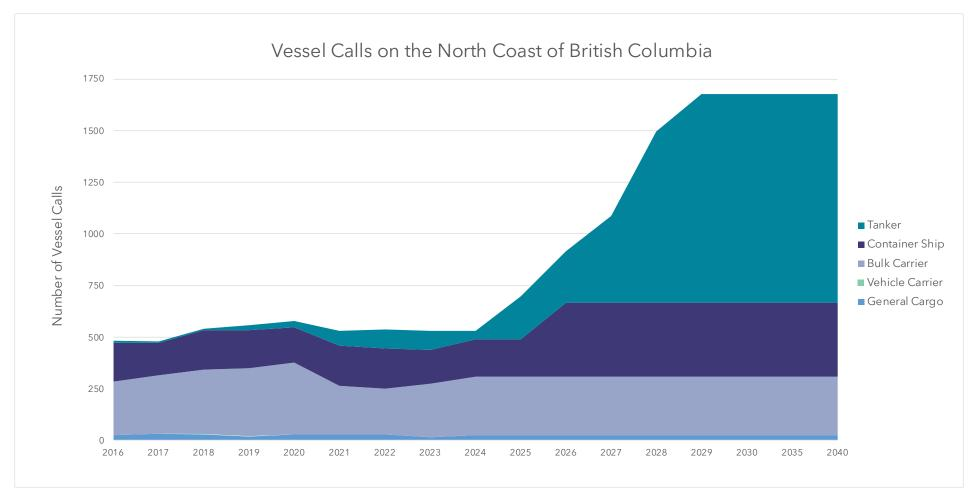




Maximum number of vessels for each project added to the average traffic from 2016 – 2023.



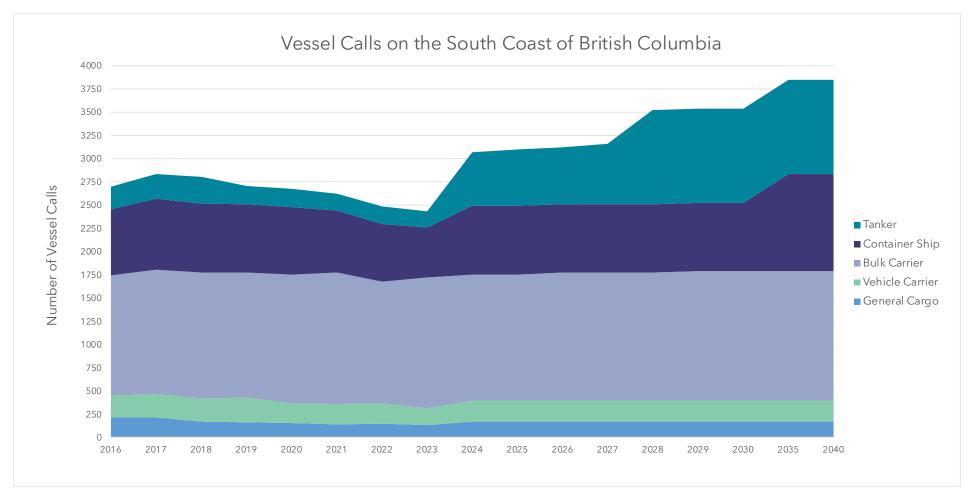
North Coast in Focus



Forecast for vessel traffic on the North Coast of British Columbia 2024 – 2040 based on the maximum number of vessels for each project added to the average traffic from 2016 – 2023.



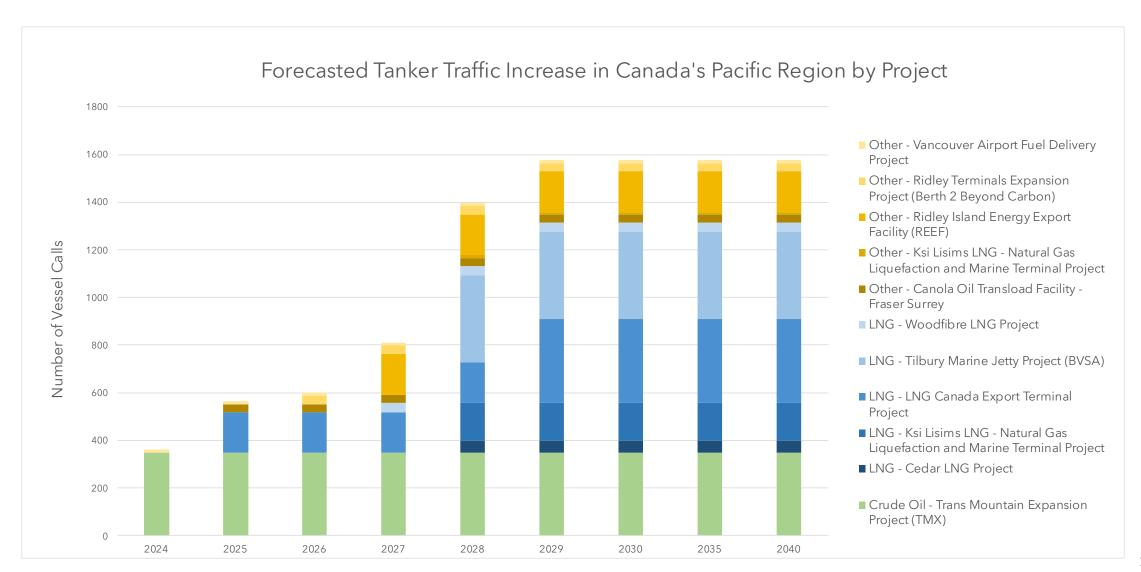
South Coast



Forecast for vessel traffic on the South Coast of British Columbia 2024 – 2040 based on the maximum number of vessels for each project added to the average traffic from 2016 – 2023.

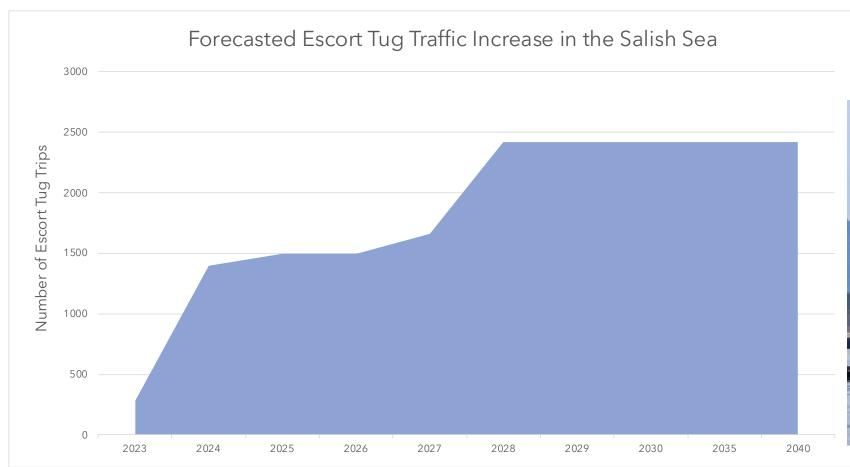


Understanding Forecasted Growth in Tanker Traffic





Increase in Escort Tug Traffic





https://www.seaspan.com/stories/a-decade-in-the-making-haisea-guides-first-Ing-carrier-into-kitimat/

Forecasted increase in escort tug traffic in the Salish Sea 2023 – 2040.



Current Status of Project

VTF-PR Project Name	Under Review	Final Investment Decision	Construction	VTF-PR Forecast Start Date (min)
Centerm Expansion Project				2023
Vancouver Airport Fuel Delivery Project				2023
Trans Mountain Expansion Project				2024
Canola Oil Transload Facility - Fraser Surrey				2025
LNG Canada Export Terminal Project (Phase 1)				2025
Fairview Container Terminal Stage 1B (North) Expansion Project				2026
New Potash Export - Westshore				2026
Ridley Terminals Expansion Project (Berth 2 Beyond Carbon)				2026
Ridley Island Energy Export Facility (REEF)				2027
Woodfibre LNG Project				2027
Cedar LNG Project				2028
Ksi Lisims LNG - Natural Gas Liquefaction and Marine Terminal Project				2028
Tilbury Marine Jetty Project				2028
Delta Grinding Facility Project				2029
LNG Canada Export Terminal Project (Phase 2)				2029
Delta Grinding Facility Project (Phase 2)				2034
GCT Deltaport Expansion - Berth Four Project				2034
Roberts Bank Terminal 2 Project				2035



QUESTIONS & DISCUSSION

Connect with us:

Tessa Coulthard
Research Lead
Tessa.Coulthard@clearseas.org