

# Projects undertaken by First Nations in the St. Lawrence:

To make marine navigation safer and more respectful of the environment and their rights

Melissa Whittom, consultation project manager

**Coralie Lessard Bolâtre**, conservation project manager - planning and marine conservation

August 31, 2022





1: Introduction


2: The FNQLSDI

3: Marine Planning and Conservation Project (MPC)

4 : Oceans Protection Plan (OPP)

1

# INTRODUCTION



#### THE RELATIONSHIP OF FIRST NATIONS TO THE MARINE ENVIRONMENT

#### ST. LAWRENCE RIVER





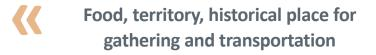








#### THE RELATIONSHIP OF FIRST NATIONS TO THE MARINE ENVIRONMENT





Vital element for our activities, development focused on integration, for fishing as well as for tourism



Living environment, subsistence, trade, history, and various perspectives for the future



Deep attachment, attraction, curiosity













#### PRESENTATION OF THE FNQLSDI

APNOL

Assemblée des Premières Nations Québec-Labrador (41 chefs des Premières Nations au Québec et 2 chefs des Premières Nations au Labrador)

Assemblée des chefs du CEPN

#### SECRÉTARIAT DE L'APNQL

Secrétariat de l'Assemblée des Premières Nations Québec-Labrador



Commission de la santé et des services sociaux des Premières Nations du Québec et du Labrador



#### **CDRHPNQ**

Commission de développement des ressources humaines des Premières Nations du Québec



#### **CDEPNLQ** Commission

de développement économique des Premières Nations du Québec Nations du Québec et du Labrador



Institut de développement durable des Premières et du Labrador



Conseil en éducation des Premières Nations



Founded in 2000

Supporting the 43 FN communities in Quebec Labrador

Responding to **issues** (Economic, social & environmental)

**Support** communities in their activities

Provides its **expertise** to the AFNQL



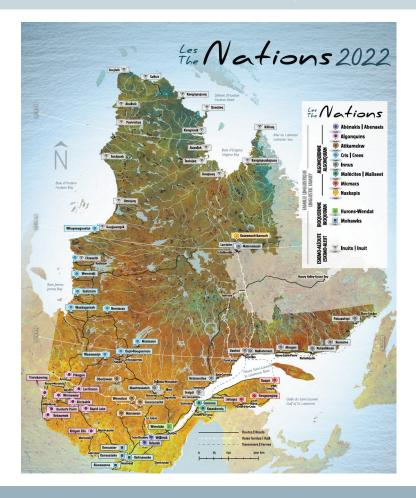








# FIRST NATIONS IN QUEBEC



**10 First Nations** 

43 communities









# SECTORS OF ACTIVITY





Culture and language





Comprehensive Community Planning













# SECTORS OF ACTIVITY





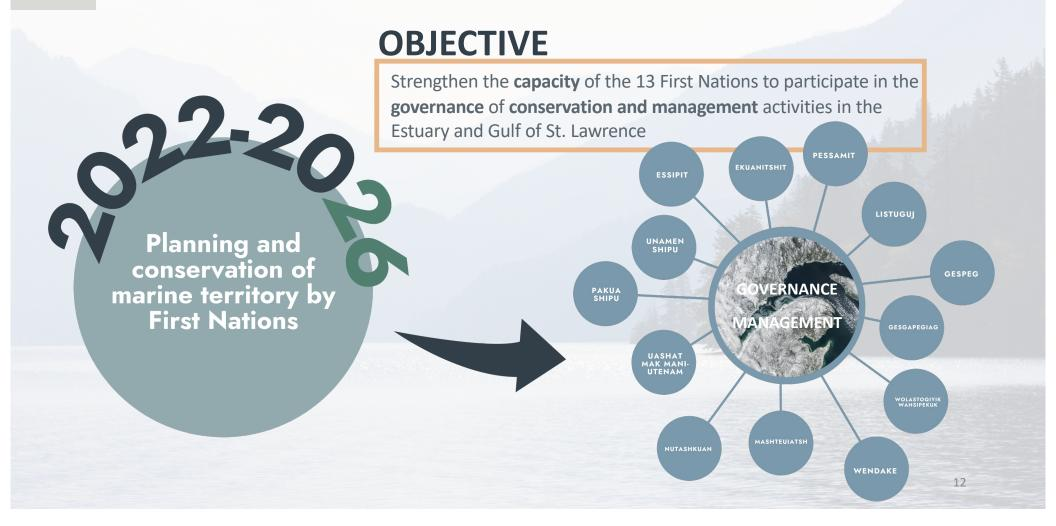








# PROJECT OBJECTIVE



# THEMES







# OPPORTUNITIES AND CHALLENGES OF THE MSP



**First Nations become decision-makers** 





Better participation in decision making in marine activities, including shipping



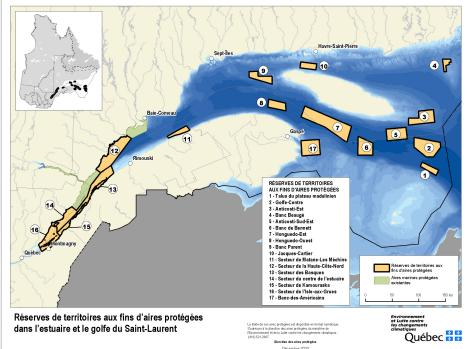
Current Issue: Docking of activities on the St. Lawrence river

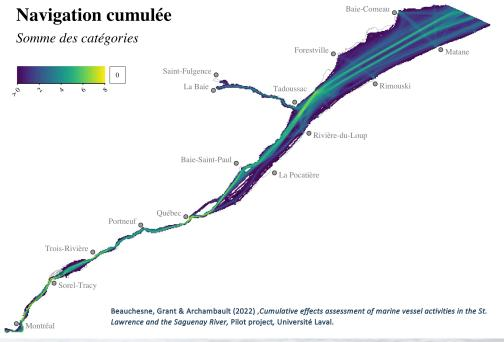
### MPA: SITUATION IN QUEBEC



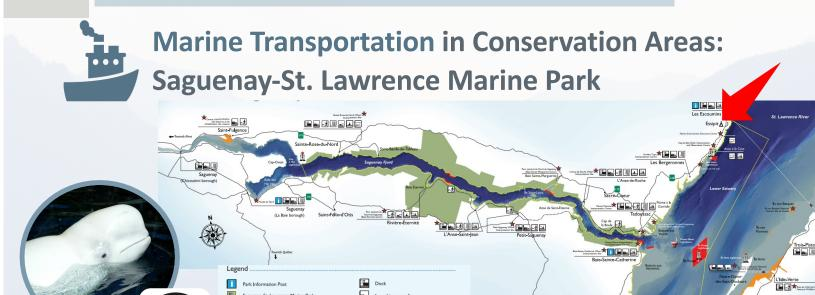
# Joint federal-provincial MPA network: balancing conservation and economic activities?







# MPA: SITUATION IN QUEBEC



For further informations: parcmarin.qc.ca/protect/








16

Saguenay-St. Lawrence Marine Park, 2016

4

# OCEANS PROTECTION PLAN: FIRST NATIONS EXPERIENCES IN QUEBEC



# THE OCEANS PROTECTION PLAN

The Oceans Protection Plan (OPP) aims to **improve confidence** in the **marine safety system** through multiple **initiatives** in a variety of areas.

#### FOR THE PROVINCE OF QUEBEC IT IS...

- √ 22 initiatives
- ✓ More than 50 engagement sessions

And most importantly...

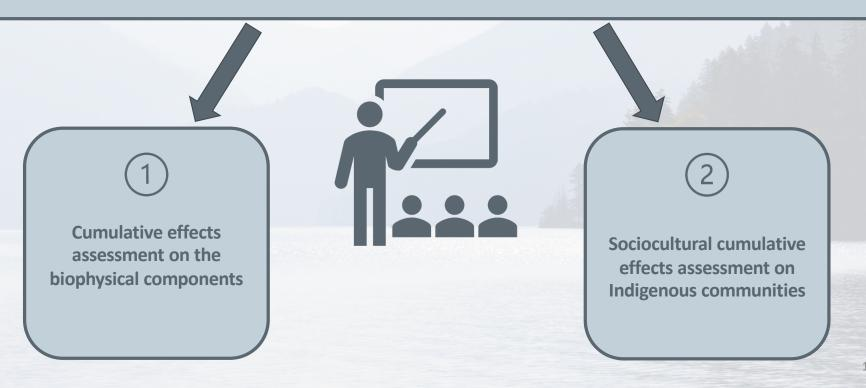
An increased collaboration with First Nations and coastal communities!



# 1.PILOTE PROJECT

#### **Cumulative effects of marine vessel activities in the St.Lawrence/Saguenay Rivers**

**OBJECTIVES:** To develop an analysis methodology <u>and</u> to conduct a cumulative effects assessment of marine activities in the St. Lawrence (fluvial section and estuary) and the Saguenay Rivers in Quebec.



# 1.PILOTE PROJECT

#### Cumulative effects of marine vessel activities in the St.Lawrence/Saguenay Rivers

2

Assesment of sociocultural cumulative effects on Indigenous communities 
« St.Lawrence Cultures & Nations »

#### **Research Questions**

1. How to assess sociocultural cumulative effects of natural resources development on indigenous communities?

2. What are the implications of cumulative effects of marine vessel activities on the connection to the land of Indigenous communities along the St-Lawrence and Saguenay Rivers?

#### 1.PILOTE PROJECT

#### Cumulative effects of marine vessel activities in the St.Lawrence/Saguenay Rivers



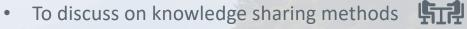
Assesment of sociocultural cumulative effects on Indigenous communities « St.Lawrence Cultures & Nations »

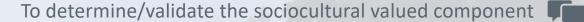
#### The Working Group

#### **5 Nations involved**

Kanien'kehá:ka (Mohawks)
W8ban-Aki
Huron-Wendat
Innus
Wolastoqiyik Wahsipekuk

#### 6 workshops:









Connexion to the land

#### **Building Successful Partnerships**

#### **OBJECTIVES:**

- 1. Promote reconciliation
- 2. Negotiate regional partnership agreements and measures with interested indigenous groups
  - 3. Improve marine safety and environmental response in our oceans and coastal areas

As of May 2021, partnerships have been established with 8 indigenous communities and organizations in the St. Lawrence region to recruit marine liaison officers.

#### **Enhanced Maritime Situational Awareness (EMSA)**

- A geographic information system (GIS) set up in 2019
  - Part of the Enhanced Marine Awareness Initiative
- A partnership with 13 indigenous and coastal communities across Canada

#### Pilot projects in Quebec:

- (1) Conseil de la Première Nation des Innus Essipit
  - Mohawk Council of Kahnawà:ke

#### **Enhanced Maritime Situational Awareness (EMSA)**

Pilot project from the Conseil de la Première Nation des Innus d'Essipit

# Monitoring of whale-watching cruises and use of the territory

- The GIS features a map of cruise ship routes
- Managers are able to locate their vessels through the GIS
  - Opportunity for the community to demonstrate its use of the territory

# Scatter chart and relationships with whale behavior

- Location of whales
- Annual comparisons
- Observations facilitate decision making on vessel traffic

#### **Enhanced Maritime Situational Awareness (EMSA)**

Pilot Project from the Mohawk Council of Kahnawà:ke

Implementation of an automatic vessel identification system

Improve accessibility to the territory

Air quality monitoring

# IN SUMMARY...

#### **OPP**

- Beneficial to several FNs
- A lot of work remains to be done


#### St. Lawrence River Regional Assessment

- An initial request from the Mohawk Council of Kahnawà:ke
- A collaboration between the Canadian Impact Assessment Agency and the Province of Quebec
- Aims to help inform future project-specific federal impact assessments and decisions in the area









# FNQLSDI FIRST NATIONS OF QUEBEC AND LABRADOR SUSTAINABLE DEVELOPMENT INSTITUTE

# Tshinashkumitnau Woliwon Tiawenhk Wela'lin Merci Thank you

#### To contact us:

Coralie Lessard Bolâtre, conservation project manager - planning and marine conservation clessard@iddpnql.ca
418-573-6713

Mélissa Whittom, consultation project manager, Mwhittom@iddpnql.ca 418-609-2227

First Nations of Quebec and Labrador Sustainable Development Institute
418-843-9999